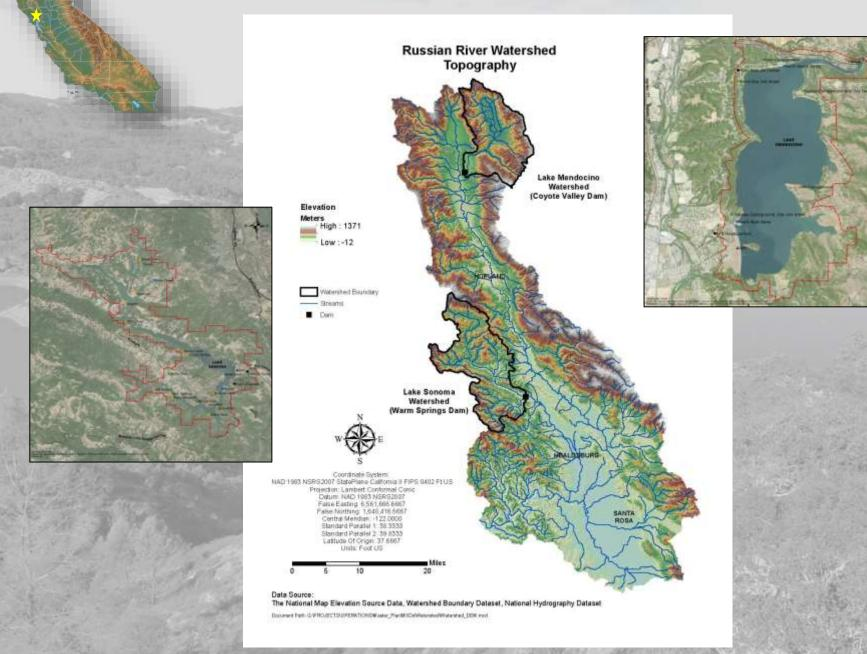


# LAKE SONOMA MASTER PLAN REVISION

PUBLIC MEETING
OCTOBER 22, 2019
LAKE SONOMA VISITOR CENTER


## **Russian River Watershed**



### PURPOSE AND INTENT OF MASTER PLANS

The Corps defines a Master Plan as:

"The strategic land use management document that guides the comprehensive management and development of all project recreational, natural and cultural resources throughout the life of the water resource development project."



Source: Chapter 3 of EP 1130-2-550 available at www.usace.army.mil/library/publications


## The "BLUF" (Bottom Line Up Front):

- ➤ MP Revisions are focused on Resource Stewardship & Recreation (not Lake Operations or Water Management)
- ➤ Life of a Master Plan is 25 years, with reviews every five years, resulting in Supplements or Revisions (depending on need)
- ➤ Result of MP Revision = Recommendations (i.e. actions need authorization, appropriation, & evaluation to implement)

### WHY REVISE THESE MASTER PLANS?

of Engineers

- Outdated (>25 years old)
- Land Use Classification changes
- Increased pressures on natural resources management
- Predict future growth and visitation patterns
- Consider historical, current and anticipated future uses of lands and water at both lakes



### NO WATER MANAGEMENT CHANGES

- Master Plans will not change how the water in the lake is managed
- Natural resources and recreation management changes <u>must</u> be implemented within the constraints of the primary (authorized) purposes of the reservoirs

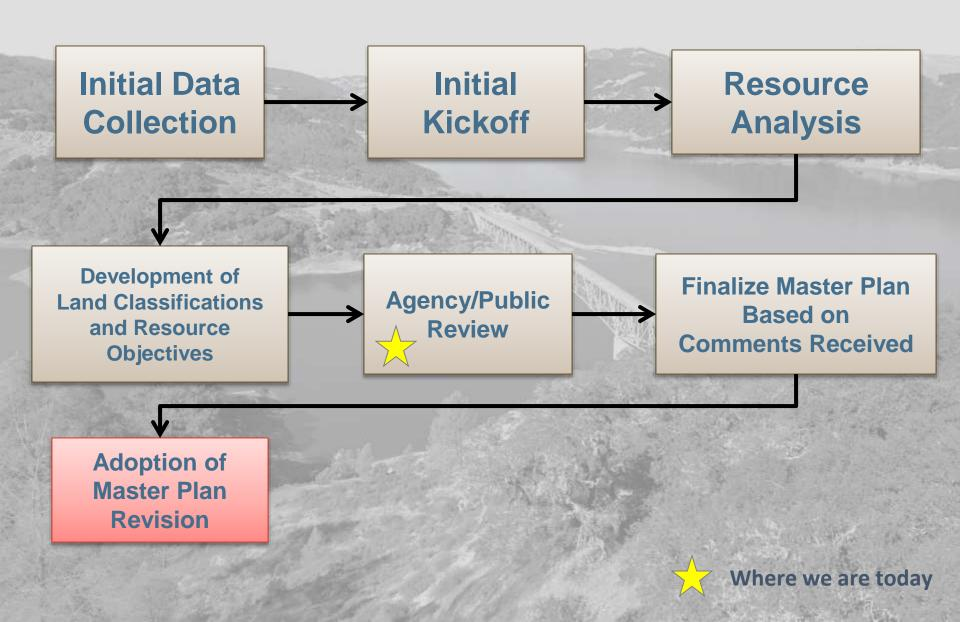


### THE MASTER PLANNING PROCESS

Accomplished by an interdisciplinary team of Corps employees from the San Francisco District and Sacramento District

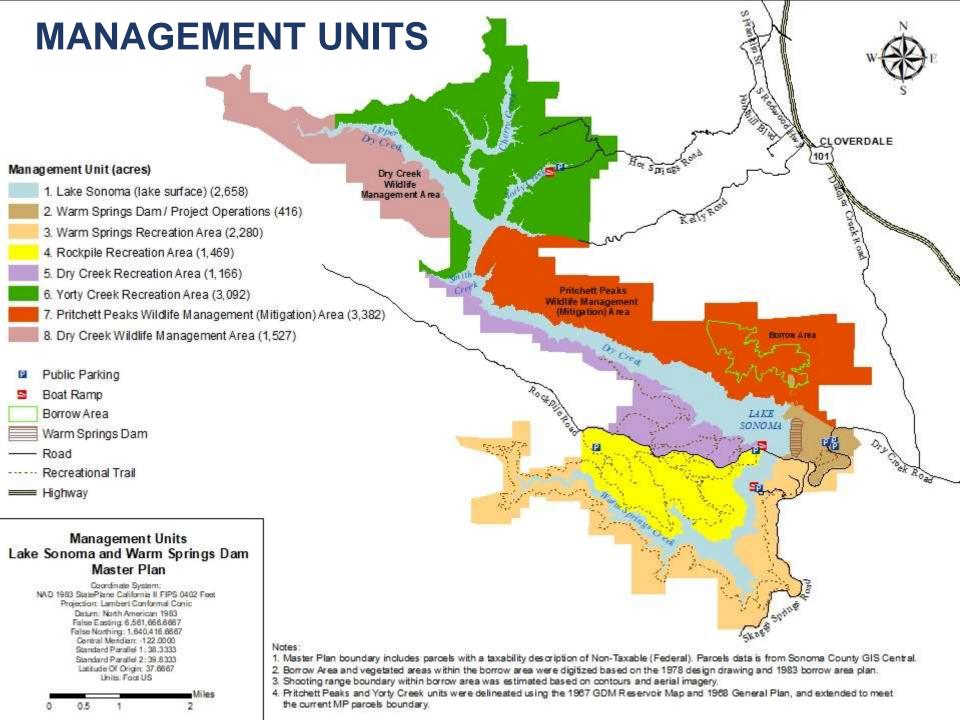


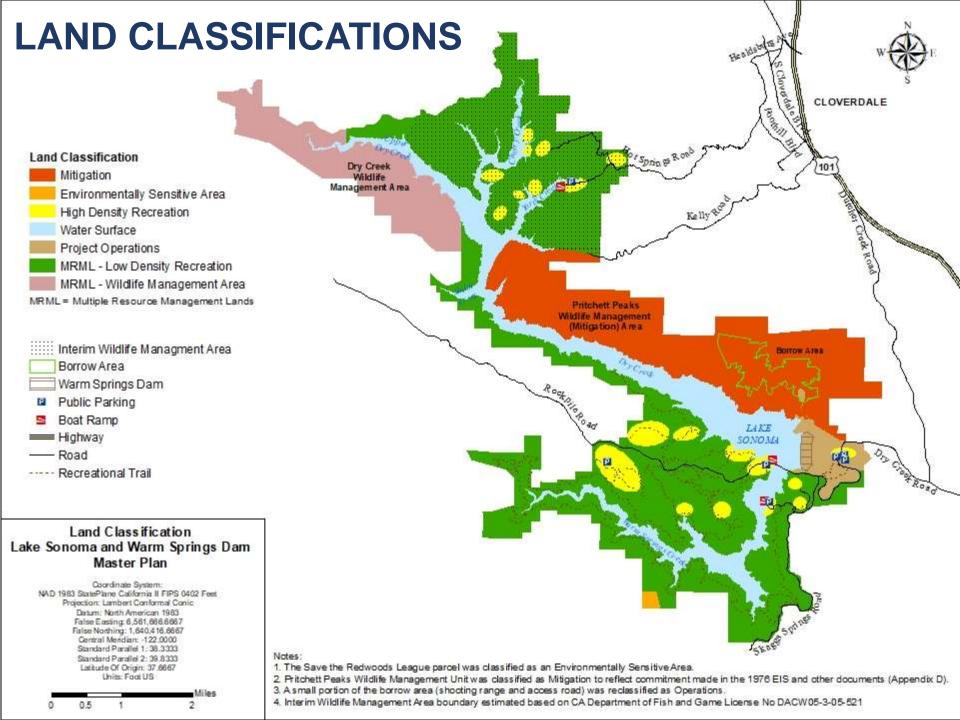
## THE MASTER PLANNING PROCESS



### LAKE SONOMA RECREATION







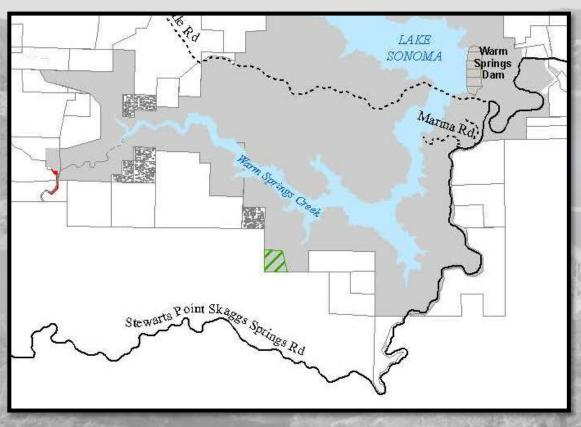


# CHANGES TO LAND USE CLASSIFICATION: PRITCHETT PEAKS WILDLIFE MANAGEMENT



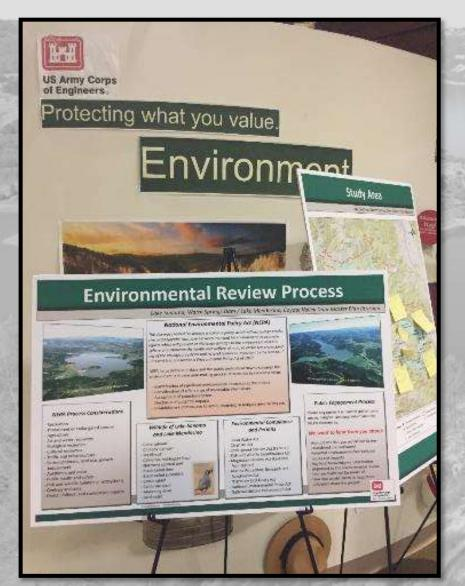
2.13 To compensate for loss of wildlife habitat resulting from filling Lake Sonoma and for the 180 acres of additional habitat that will be taken for roads, parking areas and similar permanent features, a wild-life management area will be established on approximately 3,200 acres of land (including 400 acres of borrow site) located adjacent to the reservoir in the Pritchett Peaks area north of Dry Creek and South of Kelly Road. A program has been developed to improve habitat for deer, quail and other wildlife species in the management area.

# ADDITIONAL LANDS AND USE CLASSIFICATION: SAVE THE REDWOODS LEAGUE





# NATIONAL ENVIRONMENTAL POLICY ACT: ENVIRONMENTAL DOCUMENTATION



- Applies to all Federal Actions (including Master Plan Revisions)
- Requires Federal agencies to CONSIDER and DOCUMENT the environmental impacts of their proposed actions as part of an agency's OVERALL planning and decision-making
- Requires Federal agencies to cooperate with Tribal, Federal, state and local governments, and other concerned public and private organizations and citizens during project planning

## **Current schedule:**

Comment period: Oct 4 – Nov 4
Send comments to
SonomaMP@usace.army.mil

Review/Edit/Circulate for District Engineer (DE) signature: December TBD

## Website:

## https://www.spn.usace.army.mil/master-Plans/



Careers \*

Search San Francisco Q

US Army Corps of Engineers San Francisco District



Master Plans

#### Master Plan Public Meetings

Comments on the Bay Model Visitor Center Master Plan can be emailed to: baymodel@usace.army.mil

Comments on the Lake Mendocino Master Plan can be emailed to: mendocinomp@usace.army.mil

Comments on the Lake Sonoma Master Plan can be emailed to: sonomamp@usace.army.mil

#### What is a Master Plan?

A master plan is the strategic land use management document that guides the comprehensive management and development of recreation, natural and cultural resources at Corps facilities. It does not address water management operations, associated prime facilities (dam, spillway etc.), or shoreline management; those operations are outlined in separate documents. After a master plan is revised, the operational management plan and shoreline management plan would both be revised to be consistent with the goals identified in the master plan.

#### Why update the Master Plan?

Some plans may have become outdated because of changes in Corps regulations and community needs. A master plan revision will classify the government lands around the lake based on environmental and socioeconomic considerations, public input, and an evaluation of past, present, and forecasted trends. Updates are stewardship-driven and seek to balance recreational development and use with the conservation of natural and cultural resources.

#### Why should this matter to me?

The master plans are intended to be guided by public interests consistent with the authorized purpose of the project. Public input will also help to shape how the projects are managed and resourced. Therefore, as a member of the public, whether a local business, recreational user, local interest group member, or project partner, you are encouraged to let us know your interests in the project so that we can update the master plan to support your needs and interests

#### LAKE SONOMA

#### 2019 Public Review Draft Master Plan Revision

- \* Appendix A: Draft Environmental Assessment
- \* Appendix B: Pertinent Laws
- \* Appendix C: Save The Redwoods Parcel Deed
- \* Appendix D: CDFW Agreement

#### 2019 Public Review Draft Master Plan Revision (508)

- \* Appendix A: Draft Environmental Assessment (508)
- \* Appendix B: Pertinent Laws (508)
- \* Appendix C: Save The Redwoods Parcel Deed (508)
- \* Appendix D: CDFW Agreement (508)

#### Master Plan (Original 1979 Version)

Fact Sheet

Study Area Aerial

Study Area Topo

**Environmental Review Process** 

## **Points of Contact:**

Lead Planner – Hunter Merritt (SPK)

Hunter.Merritt@usace.army.mil

Lake Sonoma Park Manager – Chris Schooley (SPN)

Christopher.G.Schooley@usace.army.mil

Resource Management Specialist – Jonna Hildenbrand (SPN)

Jonna.M.Hildenbrand@usace.army.mil

SPN Public Affairs – Brandon Beach (SPN)

Brandon.A.Beach@usace.army.mil

Environmental Lead - Eric Jolliffe (SPN)

Eric.F.Jolliffe@usace.army.mil

Cultural Resources Lead – Jessica Tudor Elliott (SPK)

<u>Jessica.L.TudorElliott@usace.army.mil</u>



### **OPEN HOUSE!**

# PLEASE VISIT THE POSTERS AND ASK QUESTIONS

PLEASE LEAVE COMMENTS AT THE TABLE

**PLEASE STAY IN TOUCH!** 

